

Audio Nomad

Daniel Woo, Nick Mariette, James Salter, *School of Computer Science and Engineering, University of New South Wales*
Chris Rizos, *School of Surveying & Spatial Information Systems, University of New South Wales*
Nigel Helyer, *Sonic Objects: Sonic Architecture*

BIOGRAPHIES

Dr. Daniel Woo is responsible for Human Computer Interaction teaching and research in the School of Computer Science and Engineering, University of New South Wales. Current projects are focused around the development of user interfaces both in terms of engineering and usability. Audio Nomad is a key research area for his group. His research and commercial background is strongly associated with speech, audio and mobile computing, having worked on projects in the areas of speech recognition, speech synthesis, telephone applications and handheld software.

Chris Rizos is a graduate of UNSW; obtaining a Bachelor of Surveying in 1975, and a PhD in 1980 in satellite geodesy. Chris is currently the Head of the School of Surveying and Spatial Information Systems at UNSW. He has been researching the technology and high precision applications of GPS since 1985, and established over a decade ago the Satellite Navigation and Positioning group at UNSW, today the premier academic GPS and wireless location technology R&D laboratory in Australia. Chris is a Fellow of the International Association of Geodesy (IAG), Chair of the IAG's Commission 4 "Positioning and Applications", member of the Executive of the U.S. Institute of Navigation's Satellite Division, and a member of the Governing Board of the International GNSS Service.

Dr. Nigel Helyer (a.k.a. Dr Sonique) is an Australian-based Sculptor and Sound Artist with an international reputation for his large-scale sonic installations, environmental sound sculpture works and new media projects. He is actively engaged in collaborative and trans-disciplinary projects that seek to synthesise cultural and scientific practice. He is currently an honorary associate in Architectural Acoustics at the University of Sydney and a Professorial Visiting Fellow at the University of New South Wales working in the area of Virtual Audio Reality. <http://www.sonicobjects.com>

Nick Mariette is a PhD student researching spatial audio synthesis and perception in the augmented reality setting. He developed the multi-channel and binaural spatial sound software components for Audio Nomad artworks. Prior to

resuming study, from 1998 to 2003 he worked at spatial audio company Lake Technology, first as an audio software and systems engineer, and most recently as product manager for the Huron spatial audio workstation. Nick also produces live and radiophonic experimental audio compositions, and practices ambisonic surround sound field recording.

James Salter is an MSc student at the School of Computer Science and Engineering, University of New South Wales. His research focuses on probabilistic human positioning using existing wireless network infrastructure. He hopes that by developing robust, accurate positioning using existing technology, context aware computing can flourish even in the absence of expensive dedicated positioning hardware. Audio Nomad is an application that benefits from this approach as well as a research platform. James also produces complex but allegedly musical electronic music in his spare time.

ABSTRACT

Audio Nomad comprises a series of cross-disciplinary art/science projects working on the concept of GPS-driven location-based audio applications. Project outcomes in the form of artworks enable a user or audience to experience a virtual audio world situated within the real world, as a spatial composition of sounds seeming to originate from real objects. Two-dimensional audio spatialization simulates realistic sound sources, and non-spatialized sounds may also be used as location-based content. Conceptually, sound is used to reveal information or create an aesthetic, often composed of a combination of oral histories, archival audio, site-specific historical information, field recordings, and music. The outcome is a culturally significant public sound artwork utilizing this new location-based audio medium – an application of global positioning, audio technologies, and software engineering.

As GNSS technologies become more ubiquitous, Audio Nomad can take advantage of new platforms such as mobile phones. This unique multidisciplinary collaboration has driven the design of tools with great creative potential to provide new alternative location-based services poised to engage and appeal to the imagination of future GNSS users.

INTRODUCTION

Audio Nomad comprises a series of cross-disciplinary art/science projects working on the concept of GPS-driven location-based audio applications. Project outcomes generally take the form of artworks that enable a user or audience to experience a virtual audio world situated within the real world, so that the user perceives sound content as though it originates from real objects around them. Two-dimensional (2D) audio spatialization is used to simulate realistic situated sound sources, while non-spatialized sound sources may also be used as location-based content. Conceptually, sound is used to reveal information or create an aesthetic, often using site-specific historical information amongst other audio elements. The goal at the outset of this project was to marry technology with art to produce culturally significant public audio artworks utilizing this new location-based audio medium – an application of global positioning, sound design and software engineering.

The Audio Nomad team is a fruitful synergy balancing artistic and technical demands, aimed at pushing the research and development of location-based audio capability. The project has been funded for three years (2004 to 2006) as an Australian Research Council linkage grant with the Australia Council for the Arts (LP0348394). To date, Audio Nomad has deployed the location-based audio concept twice as a ship-based multi-speaker installation: *Syren*, presented at the 2004 International Symposium on Electronic Art (ISEA) on the Baltic Sea, and *Syren for Port Jackson* on Sydney Harbour (March 2006). The team is presently testing a system for pedestrian users (*Campus Navigator*) and conceptualizing one future pedestrian-based deployment before project completion (*Virtual Wall*).

CONCEPTUAL AND SONIC OBJECTIVES

Audio Nomad projects place strong emphasis on a highly imaginative, creative approach to sound design and composition that highlights the potential of this emergent field of location-based spatial audio. Unlike conventional sound or musical composition, location based audio requires sensitive consideration of environmental and geographic context.

Pedestrian projects in particular require significant attention to user behaviour and their unpredictable interaction with the content via position, speed and heading in relation to the architectural/urban environment. Conceptually and sonically, the principal challenge of all Audio Nomad projects, whether ship-based, or for pedestrian users is to develop a ‘compositional’ strategy able to deliver a non-linear but coherent ‘field’ of location-based audio.

WORKFLOW AND APPROACH TO CREATE SUPPORTING TECHNOLOGIES

A very important goal of the software engineering work is the development of reusable tools and workflow design for the creation of location-based audio content by non-technical users, not just a one-off implementation for each new work.

From the ISEA experience in 2004 we learned that the art community is usually focused on building exhibits as “one off” development exercises. We came to realise that our approach to develop tools for location-aware audio design was fairly unique in that community and gave us the capability to design location-aware content in an efficient manner that was not specific to one type of deployment environment.

Designing the tools around user needs [1], in this case the principal artist, helped the artist’s ability to work efficiently with the tool and lock project focus on real problems. The design was participatory in conceptualisation but incorporated regular usability evaluations to identify both design issues and bugs in the software system.

AUTHORING TOOL

The editing tool is a compositional environment in which the location of the listener triggers audio as though it were a spatial “playhead”. Unlike conventional audio tools where the playhead is directly related to time, location-based audio design has a 2D playhead that could follow a variety of paths.

The editing environment has undergone two revisions. The first prototype, *VectorMap* (Figure 1) was developed specifically for the ISEA deployment on the Baltic Sea. The second prototype, *MapView* (Figure 2) is a more general tool that can produce content for both multispeaker and handheld environments. *MapView* adopts attributes expected of a software application used in a more conventional audio production environment.

Understanding the audio artist workflow is a significant aspect of the project. The mechanisms provided to the artist to choose, add, remove, adjust and refine the audio content will impact on the creativity and efficiency of the editing process. Being able to audition the evolving content and experimenting with different combinations is a key factor for success.



Figure 3 – view of *Syren* ISEA, showing two speakers and Baltic Sea landscape



Figure 5 – *Syren for Port Jackson*: the ferry Regal, showing the DGPS antenna, with Sydney city in the background

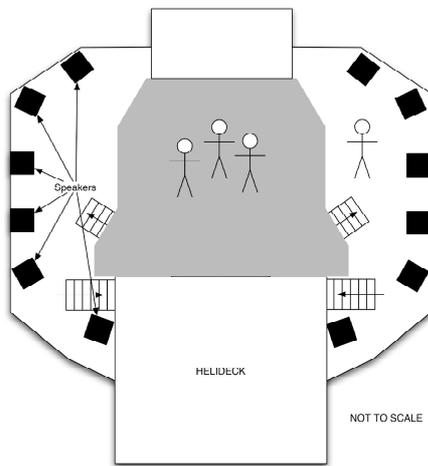


Figure 4 – Upper deck layout on the Opera cruise ship, for *Syren* at ISEA, depicting grey central audience area surrounded by 12 loudspeakers

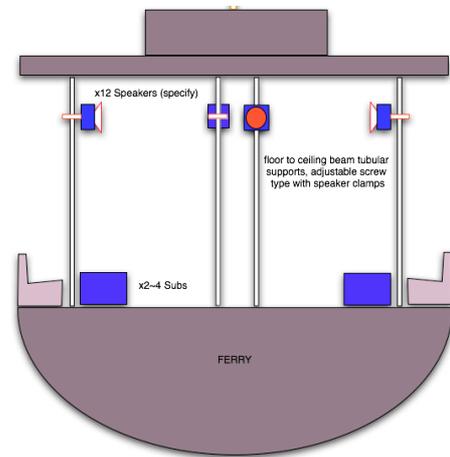


Figure 6 – *Syren for Port Jackson*: Layout inside the ferry Regal, showing loudspeaker placement and seating

SYREN FOR PORT JACKSON

In March 2006, *Syren for Port Jackson* (*Syren PJ*) presented essentially the same concept deployed on Sydney Harbour (Figure 5, Figure 6) as an exhibit in conjunction with the New Constellations conference at the Museum of Contemporary Art. *Syren PJ* presented spatial audio relating to the contemporary and historical, natural, built and cultural environments surrounding Sydney Harbour. For *Syren PJ*, the content authoring software (MapViewer) was redeveloped to use orthophoto images as the background upon which the artist can lay out location-based audio content.

CAMPUS NAVIGATOR AND VIRTUAL WALL

Campus Navigator and *Virtual Wall* are both works-in-progress that deploy location-based spatial audio for pedestrians listening on headphones. The hardware platform is presently a handheld computer using an integrated GPS receiver, with head-mounted antenna and digital compass to determine the user's current position and orientation. *Campus Navigator* will provide an artistic location-based audio guide for the University of New South Wales campus, as an initial trial of the solution for a handheld platform.

VIRTUAL WALL

Virtual Wall is an augmented audio reality artwork proposed for the Mitte in Berlin. The project will trace the physical course of the now absent Berlin Wall through the predominantly re-built city centre with a complex location sensitive soundscape formed from a mixture of historical material (oral histories and public speeches for example) with fictional audio narratives, music and ambient effects. *Virtual Wall* will operate in the space between the public and private lives - balancing material from public broadcast sources with intimate stories and characters.

Narrative themes will be developed from historical and cultural research and we anticipate forming partnerships to undertake both the background research and generation of content (recorded as multi-lingual voice narratives). Spatial and architectural 'keynote' objects are also important compositional elements.

Complexity, Time and Space

The construction and the experience of *Virtual Wall* will occur within both a time domain and a spatial domain. Whilst the experience of audio is by nature temporal and generally continuous, the experience of a spatially constructed soundscape is far less predictable, particularly when the user is free to choose where to walk at any time. Further to this, the content of the work itself will address historical and contemporary time periods, adding further complexity, requiring compositional decisions about how to design interactions between user time and position, and content time and location.

Although the work is spatially bounded (albeit in a large area some 4,000 metres by 400 metres) and has a principal vector in the path of the wall, the compositional structure does not impose a spatial hierarchy or even propose an explicit spatial structure. Spatio-temporal complexity is generated by both the pace of walking through the physical landscape (and ipso facto through the soundscape) in combination with the temporal duration of individual sound events and their position which may be fixed in absolute space, coupled to a trajectory or positioned relative to the participants position.

Technical and Research Challenges

Virtual Wall proposes a range of complex technological challenges. Our proposed project area is a 4km section of the wall running either side of the new Parliament building (for example, Figure 7) and thus needs to incorporate a huge amount of audio data, distributed over a large geographical area.

The compositional environment needs to address not only creative requirements, but also the pragmatics of cueing and guiding the users over a large geographical terrain, focused on the path of the vanished wall (a sharply defined linear track). Only a few 'natural' limits exist to where a participant can walk (e.g. the river) but many competing points of interest will lie outside the project's geographic scope, therefore sound behaviour compositional designs must be developed to indicate the project boundaries and retain the auditor's interest.



Figure 7 – Berlin, adjacent to the Brandenburg Gate: one of the proposed sites of *Virtual Wall* audio content

Position determination that is reliable and accurate enough is a potential problem that may be addressed by using alternative technologies to GPS, discussed in a later section of this paper. Wireless LAN may also be employed to stream the many hours of audio required by the geographically large active deployment area, which may not fit onto mobile device storage.

MULTIPLE DEPLOYMENT CAPABILITY

A core aim of Audio Nomad is to produce outcomes spanning multi-speaker ship-based deployments through to the handheld version for pedestrian use. The development approach has been to focus on one design tool that could generate content for multiple platforms.

The second Audio Nomad software system, MapViewer, is scalable to several different deployment platforms of varying processing power and mobility. MapViewer, running on Mac OS X, can itself function as both studio and laptop-based design tool, or as a deployment platform primarily for ship-based multi-speaker installations. Content developed using MapViewer can be also be deployed to a mobile device for individual pedestrian user playback. Deployment content data is packaged as an XML document and compressed mp3 sound files, which can be transferred to the mobile device using a memory card. Devices interpret the content and render it according to their processing capability. Currently, the sole deployment platform is Pocket PC. The Audio Nomad team is also developing a custom mobile playback device, and mobile phones or mp3 players may be targeted in the future.




Figure 9 – Prototype LocataLite

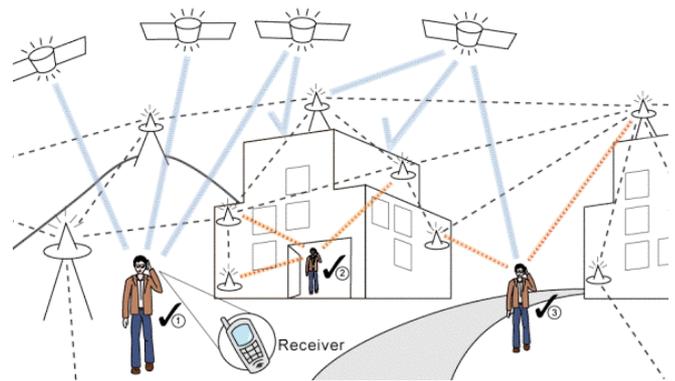


Figure 10 – Locata can be used indoors and in urban or other environments where GPS cannot

SUMMARY

Audio Nomad projects are developing the creative and technical possibilities of location-based playback of spatialized audio content, using GPS and digital compasses to provide user position information. As GPS technology becomes more ubiquitous, Audio Nomad is well placed to take advantage of new platforms such as mobile phones. The developed technology considers multi-platform deployments, with playback architectures such as streaming audio and reduced sound spatialization implementations to enable content scaling to fit devices from ship-based systems to pedestrian handheld devices. Research has also focused on the design of efficient authoring tools, and workflows for the creation of content for multiple deployments. This unique multidisciplinary collaboration has driven the design of tools with great creative potential to provide new alternative location-based services poised to engage and appeal to the imagination of future GNSS users.

ACKNOWLEDGMENTS

Audio Nomad is supported by an Australian Research Council Linkage Project (LP0348394) in conjunction with the New Media Board of the Australia Council for the Arts as part of the Synapse Initiative. Thanks to OmniSTAR Australia for providing DGPS hardware used for *Syren for Port Jackson*. Thanks also to Ashley Butterworth and Ben Hudson for their work on *Syren for Port Jackson* software, and other members of UNSW Satellite Navigation and Positioning (SNAP) Lab for their invaluable help.

REFERENCES

1. Nielsen, J., Usability Engineering. (1993), San Diego: Morgan Kaufmann.
2. Cooper, A. and Reiman, R., About Face 2.0: The Essentials of Interaction Design. (2003), Indianapolis: Wiley Publishing.
3. Helyer, N., Woo, D., and Rizos, C. Syren - Sonic Cartography Becomes Audio Reality. in International Symposium on Electronic Art. (2004). Helsinki, Stockholm and Tallin.
4. Woo, D., Mariette, N., Helyer, N., and Rizos, C. Syren - a Ship Based Location-Aware Audio Experience. in International Symposium on GNSS/GPS. (2004). Sydney, Australia.
5. Mariette, N. A Novel Sound Localization Experiment for Mobile Audio Augmented Reality Applications. in 16th International Conference on Artificial Reality and Telexistence. (in press). Hangzhou, P.R.China: Springer-Verlag Lecture Notes in Computer Science.
6. Hightower, J. and Borriello, G., Location Systems for Ubiquitous Computing. IEEE Computer, (2001). 34(8): p. pp. 57-66.
7. Li, B., Salter, J., Dempster, A.G., and Rizos, C., Indoor Positioning Techniques Based on Wireless LAN, in 1st IEEE Int. Conf. on Wireless Broadband & Ultra Wideband Communications. (2006): Sydney, Australia.
8. Barnes, J., Rizos, C., Kanli, M., and Pahwa, A., A Positioning Technology for Classically Difficult GNSS Environments from Locata, in IEEE/ION PLANS. (2006): San Diego, California.